Vol 7 (2020): May DOI: https://doi.org/10.21070/ijler.2020.V7.488 Article type: (Tourism Management)

Table Of Content

Journal Cover	
Author[s] Statement	
Editorial Team	4
Article information	5
Check this article update (crossmark)	
Check this article impact	5
Cite this article	
Title page	
Article Title	6
Author information	6
Abstract	
Article content	7

Vol 7 (2020): May DOI: https://doi.org/10.21070/ijler.2020.V7.488 Article type: (Tourism Management)

ISSN (ONLINE) 2598 9928



INDONESIAN JOURNAL OF LAW AND ECONOMI

PUBLISHED BY UNIVERSITAS MUHAMMADIYAH SIDOARJO

ISSN 2598 9928 (online), https://ijler.umsida.ac.id, published by Universitas Muhammadiyah Sidoarjo

Copyright © Author(s). This is an open-access article distributed under the terms of the Creative Commons Attribution License (CC BY). To view a copy of this license, visit <u>https://creativecommons.org/licenses/by/4.0/</u>.

Page 2 of 17

Vol 7 (2020): May DOI: https://doi.org/10.21070/ijler.2020.V7.488 Article type: (Tourism Management)

Originality Statement

The author[s] declare that this article is their own work and to the best of their knowledge it contains no materials previously published or written by another person, or substantial proportions of material which have been accepted for the published of any other published materials, except where due acknowledgement is made in the article. Any contribution made to the research by others, with whom author[s] have work, is explicitly acknowledged in the article.

Conflict of Interest Statement

The author[s] declare that this article was conducted in the absence of any commercial or financial relationships that could be construed as a potential conflict of interest.

Copyright Statement

Copyright © Author(s). This article is published under the Creative Commons Attribution (CC BY 4.0) licence. Anyone may reproduce, distribute, translate and create derivative works of this article (for both commercial and non-commercial purposes), subject to full attribution to the original publication and authors. The full terms of this licence may be seen at http://creativecommons.org/licences/by/4.0/legalcode

Page 3 of 17

Vol 7 (2020): May DOI: https://doi.org/10.21070/ijler.2020.V7.488 Article type: (Tourism Management)

EDITORIAL TEAM

Editor in Chief

Dr. Wisnu Panggah Setiyono, Universitas Muhammadiyah Sidoarjo, Indonesia (<u>Scopus</u>) (<u>Sinta</u>)

Managing Editor

Rifqi Ridlo Phahlevy , Universitas Muhammadiyah Sidoarjo, Indonesia (<u>Scopus</u>) (<u>ORCID</u>)

Editors

Noor Fatimah Mediawati, Universitas Muhammadiyah Sidoarjo, Indonesia (<u>Sinta</u> Faizal Kurniawan, Universitas Airlangga, Indonesia (<u>Scopus</u>) M. Zulfa Aulia, Universitas Jambi, Indonesia (<u>Sinta</u>) Sri Budi Purwaningsih, Universitas Muhammadiyah Sidoarjo, Indonesia (<u>Sinta</u>) Emy Rosnawati, Universitas Muhammadiyah Sidoarjo, Indonesia (<u>Sinta</u>) Totok Wahyu Abadi, Universitas Muhammadiyah Sidoarjo, Indonesia (<u>Scopus</u>)

Complete list of editorial team (<u>link</u>) Complete list of indexing services for this journal (<u>link</u>) How to submit to this journal (<u>link</u>)

Vol 7 (2020): May DOI: https://doi.org/10.21070/ijler.2020.V7.488 Article type: (Tourism Management)

Article information

Check this article update (crossmark)



Check this article impact ^(*)



Save this article to Mendeley



 $^{\left(\ast\right) }$ Time for indexing process is various, depends on indexing database platform

Vol 7 (2020): May DOI: https://doi.org/10.21070/ijler.2020.V7.488 Article type: (Tourism Management)

Assessment of Eco Tourist Potential of Recreational Places of Samarkand Region

Kajian Potensi Ekowisata di Tempat Rekreasi Kawasan Samarkand

S.N. Sadikova , sitorasadykova@gmail.com, (1)

Samarkand State Architectural and Civil Engineering Institute, Uzbekistan

J.R. Sadikov , sitorasadykova@gmail.com, (0)

Samarkand State Architectural and Civil Engineering Institute, Uzbekistan

⁽¹⁾ Corresponding author

Abstract

The article covers some research data on the potential for the development of eco-tourism in recreational suburban places of the Samarkand region, in particular: Mirankul, Tepa-kul, Agalyk, Nurbulok, Amankutan, Dobusiya, Yukori Chinor, Ming Archa, Kattakurgan reservoir, Zarafshan river and others. The electronic social questionnaire Survey 123 Online of software ArcGIS from Esri was created to survey the local population of Uzbekistan on specific answers from various age groups of society. The author collected an opinion of local people about: favorite of the types of active and passive rest of the population in places of countryside rest places of the Samarkand region; the characterization of each of the presented country vacation spots was made public; the most popular time of year for going on nature in the Samarkand region; positive and negative features of specific suburban recreation areas were identified, most popular of them were matched on the map of the Samarkand region. The opinion of people about the most polluted recreation site of the Samarkand region and on possible method of penalization for vandalism and damage to flora and fauna in Uzbekistan was also revealed. All these data were processed in Excel, the statistical program SPSS, based on these data, charts, graphs and maps were compiled.

Published date: 2020-05-14 00:00:00

BY). To view a copy of this license, visit https://creativecommons.org/licenses/by/4.0/.

Vol 7 (2020): May DOI: https://doi.org/10.21070/ijler.2020.V7.488 Article type: (Tourism Management)

Author note

Sadikova S.N. ID http://orcid.org/0000-0001-5592-6765

We have no known conflict of interest to disclose.

Correspondence concerning this article should be addressed to Sitora-bonu Sadikova, Dept. of Theory and history of Architecture, SamSACEI, Lolazor st., 70. sitorasadykova@gmail.com

Assessment of eco tourist poten tial of recreational places of S amarkand region

Speaking about ecotourism, it is difficult not to overestimate its advantages, its benefits and the positive impact that this type of tourism makes in a certain region, where all the presumptions of its rapid development were created.

Ecotourism inculcates a value system, such as contemplating nature, being involved in safeguarding the natural heritage and supporting the traditional culture of local communities. Ecologic tourism as active form of recreation that includes its main aspects as:

An active form of recreation

the rational use of natural goods

the contemplation of nature

Increases a love of healthy living

involvement in the protection of the natural heritage

support of the traditional culture of local communities

The main goal of ecotourism is practical acquaintance with the natural, cultural and ethnographic features of the area - the integrity of the ecosystem is not violated. Such economic conditions are created under which the protection of nature and natural resources becomes beneficial for the local population.

This direction is rapidly developing every year in Uzbekistan. More and more Uzbek and foreign tour operators include the organization of eco-tours in the portfolio of services. Moreover, a number of companies specialize exclusively in this area. Because it is no secret to anyone that Uzbekistan is not only a treasury of world-famous ancient monuments of history and architecture: the country's climatic features give enormous scope for eco-tourism. Desert tours, mountain trips to glaciers, trips to protected areas. Initially, the sphere of tourist interests in Uzbekistan includes both active leisure and sports tourism, and travel for educational purposes, where the object of knowledge is the rich archaeological and religious history of our country.

Copyright © Author(s). This is an open-access article distributed under the terms of the Creative Commons Attribution License (CC BY). To view a copy of this license, visit <u>https://creativecommons.org/licenses/by/4.0/</u>.

Vol 7 (2020): May DOI: https://doi.org/10.21070/ijler.2020.V7.488 Article type: (Tourism Management)



Figure 1. Foto by Anvar Xojaniyazov ©OrexCA.com

According to the concept of development of the tourism sector for 2019-2025, approved by Decree of the President of the Republic of Uzbekistan Shavkat Mirziyoyev: «for the period 2010-2017, the export of tourist services doubled and amounted to 546.9 million US dollars in 2017, and in 2018 - 1,041 million US dollars. The average annual growth rate of foreign visitors until 2016 was 8%, in 2017 - 7% and exceeded 2.69 million people. At the end of 2018, the republic was visited by about 5.3 million, and in 2019 a record number of almost 7 million foreign tourists. » (2019, N UP-5611)

Along with traditional tourism in our country, there are all prerequisites for the development of ecotourism, which will undoubtedly create favorable investment conditions in the tourism sector. Distinctive features of ecotourism are the satisfaction of the recreational demand of the local population and tourists, without negative impact on the ecology of the region. However, it is eco-tourism because it is also "Eco", which is obliged to serve for the good of nature of Uzbekistan, its biodiversity and ecology. It should be emphasized that it is an unimportant fact that the development of ecotourism contributes to an increase in the environmental, educational and cultural level of both visitors and local residents.

However, increasing the flow of tourists will require the urgent implementation of environmental measures, increasing the responsibility of tour organizers for not violating the integrity of nature, respect for natural resources, for cleanliness of the area and fire safety. I would like to see now a sensitive attitude towards nature not only from the side of visitors, but also from the entire population of Samarkand region and the country as a whole. It must be remembered that the well-being of people here largely depends on the "health" of natural zones.

The Decree of the Cabinet of Ministers of the Republic of Uzbekistan "On some issues of tourism development in the Republic of Uzbekistan" dated March 10, 2015, developed an action plan to strengthen and develop the ecotourism potential of Uzbekistan. In accordance with the plan, Zarafshon State Reserve is defined as a priority development zone, where conditions are created for the development of tourism. Work in this direction is carried out in the recreation areas of the Urgut region "Yukori Chinor", "Ming archa", as well as in the mountain village of Agalyk, Samarkand region, in the sanatorium "Nurbulok" of the Nurabad region, in the area of the "Dobusiya" fortress of the Pakhtachi region and in other places .

Methods

In order to make a feasible contribution to the further development of eco-tourism in Uzbekistan, to identify the real situation in the vacation spots of the Samarkand region, I conducted a study of the level of ecotourism potential in these recreation areas, as part of an internship under the doctoral program of the DSinGIS scientific project under the auspices of Erasmus +, held in the department Geoinformatics Techno_Z University of Salzburg, Austria.

ISSN 2598 9928 (online), https://ijler.umsida.ac.id, published by Universitas Muhammadiyah Sidoarjo

BY). To view a copy of this license, visit https://creativecommons.org/licenses/by/4.0/.

Copyright © Author(s). This is an open-access article distributed under the terms of the Creative Commons Attribution License (CC

Vol 7 (2020): May DOI: https://doi.org/10.21070/ijler.2020.V7.488 Article type: (Tourism Management)

The research method is to identify the strengths and weaknesses of places of short-term out-of-town recreation of Samarkand Region, the level of development of ecological tourism in the region, and negative factors that impede this. As was revealed during the study, a social survey of the population is an effective mechanism for implementing this method. A social survey was conducted using Esri's ArcGIS software Survey 123 Online, which, based on specific answers from different age groups, revealed important data for further processing in the SPSS statistical program.

In the process of compiling this extensive and interactive online survey using Survey 123 Online from ArcGIS, the following were identified:

- 1. data on the types of recreation preferred by the people of Uzbekistan in the lap of nature: active, wellness, extreme, child-family, passive relaxation (Figure 1.);
- 2. the frequency and seasonality of rest in the lap of nature of the Samarkand Viloyat (how many times a year and at what time of the year is preferable for traveling outside the city);
- concretization of the location and level of popularity of out-of-town places (Zarafshan, Mirankul, Tepa-kul, Agalyk, Nurbulok, Amankutan, Dobusiya, Yukori Chinor, Ming archa, Kattakurgan reservoir, etc.) for family out-of-town recreation, for companies of friends and colleagues, for sports groups and extreme sports.
- 4. the opinion of the local population about the possible facts of environmental pollution in the above recreation areas; it was proposed to name the most polluted suburban resting place in the Samarkand region;
- 5. people's opinions on punishment for vandalism and clogging of natural places of rest and damage to nature.
- tips and specific suggestions from people on improving suburban recreation areas of the Samarkand region, and much more.

Results

Using the ArcGIS program, online maps were compiled showing the preferred vacation spots for the population of the Samarkand region, taking into account their location in the nature protection zone or not, taking into account their remoteness from the city, as well as attendance. For the ability to map and acquire the skill of working with maps, layers, Shp files, the basics of the Quantum GIS (QGIS) program were also studied.

For the subsequent multifaceted work - phased processing of statistical data, the basics of such computer programs as Acces, Exell, SPSS were studied. (See Diagrams No. 1-8) In the course of processing the results of the questionnaire, a complex system of calculating statistical data, such as SPSS Statistics, became necessary. Abbreviation "Statistical Package for the Social Sciences" - is a computer program for statistical data processing.

Discussion

Page 9 of 17

Vol 7 (2020): May DOI: https://doi.org/10.21070/ijler.2020.V7.488 Article type: (Tourism Management)

Узбекская версия соц.	Русская версия (24 вопроса/ 56		
Опроса (24	опрошенных):		
вопроса/	 10 открытых 		
63опроенных):	вопроса(без		
рытых сса(без ответов)	• • • • • • • • • • • • • • • • • • •		
ответов) • 12 закрытых вопросов(с выбором вариантом ответов) • 3 вопроса с конкретизац ией местоположе ния на карте) • Время заполнения:	вопросов(с выбором вариантом ответов) • 3 вопроса с конкретизац ией местоположе ния на карте) • Время заполнения: 10-12мин		
10-12мин Социальный опросник был широко распространен по ссылке и QR code (Facebook, Telegram, E-mail, Instagram итд.)			

Figure 2. Социальный опросник был широко распространен по ссылке и QR code (Facebook, Telegram, E-mail, Instagram umd.)

Vol 7 (2020): May DOI: https://doi.org/10.21070/ijler.2020.V7.488 Article type: (Tourism Management)

Diagram No. 2

Diagram No. 1

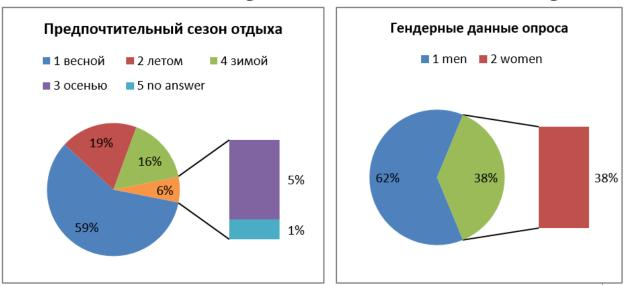


Figure 3. The results of a social survey of the population Survey123 from ArcGIS

As Diagram No. 1 shows, the seasons preferred for rest are: - spring 59%; summer -19%; winter - 16%; autumn -6%. As Diagram No. 2 shows, out of 80 people surveyed, 38% are women and 62% are men.

Vol 7 (2020): May DOI: https://doi.org/10.21070/ijler.2020.V7.488 Article type: (Tourism Management)

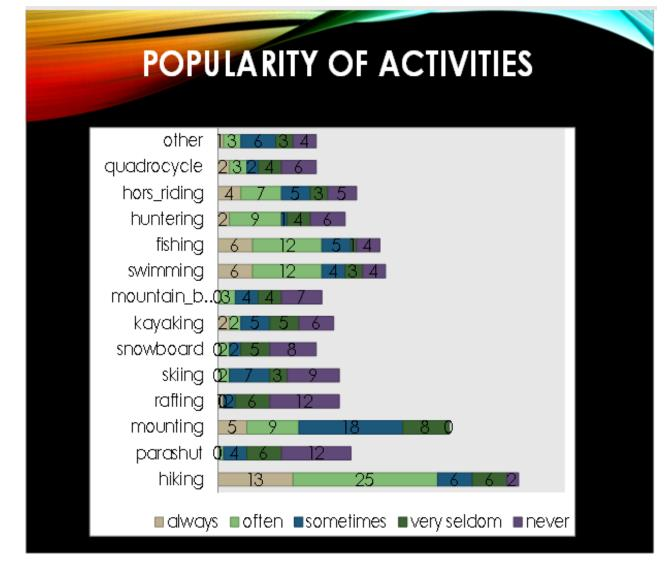


Figure 4. Diagram No. 3 Shows the popularity of activity of the people surveyed by Survey 123 Online

Page 12 of 17

Vol 7 (2020): May DOI: https://doi.org/10.21070/ijler.2020.V7.488 Article type: (Tourism Management)

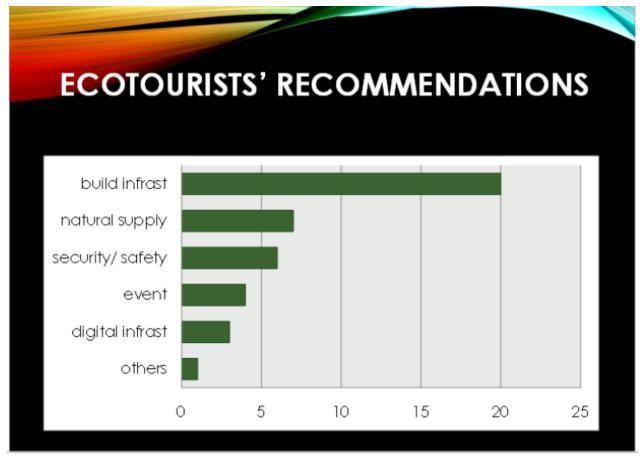


Figure 5. Diagram No. 4

In the course of a sociological survey, the respondents were given the opportunity to give advice and recommendations for the comprehensive improvement of the level of out-of-town places of Samarkand Region.

In **Diagram No.5**, the results of the respondents' opinions on measures to combat pollution of natural places of suburban recreation of Samarkand Region are revealed. The most popular answer is - fines of 52.94% of respondents and administrative punishment of 47.06%.

Page 13 of 17

Vol 7 (2020): May DOI: https://doi.org/10.21070/ijler.2020.V7.488 Article type: (Tourism Management)

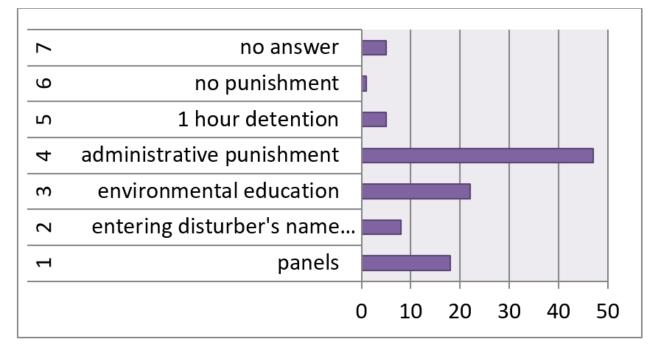


Figure 6. Diagram No.5

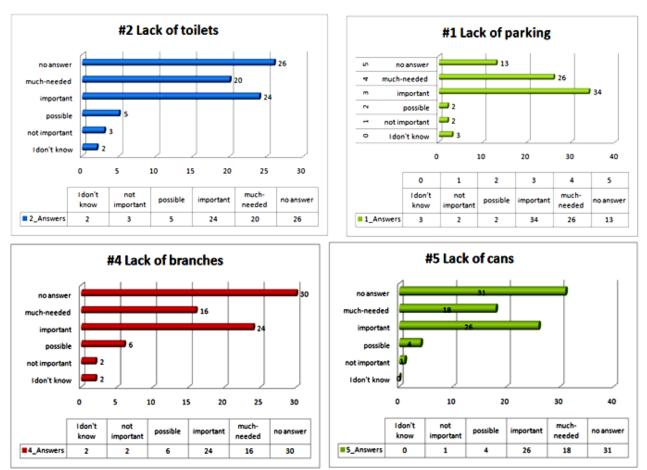


Figure 7. Diagram No.6 Ecotourists' opinions on how to improve the places of recreation in Samarkand region.

ISSN 2598 9928 (online), https://ijler.umsida.ac.id, published by Universitas Muhammadiyah Sidoarjo

Copyright © Author(s). This is an open-access article distributed under the terms of the Creative Commons Attribution License (CC

BY). To view a copy of this license, visit https://creativecommons.org/licenses/by/4.0/.

Vol 7 (2020): May DOI: https://doi.org/10.21070/ijler.2020.V7.488 Article type: (Tourism Management)

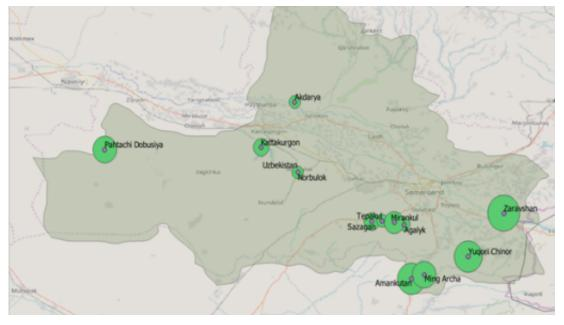


Figure 8. Diagram No.7 Differences by age groups that prefer to have a rest in different countryside rest places of Samarkand Region

The social survey also identified important criteria for choosing a place for a country holiday in Samarkand Viloyat. To the question: "What is important for you when choosing a place for a country vacation?". In the answers in the first place is the "picturesque landscape" and "guarantee of safety on vacation" -58.82%; In second place - "A place for passive rest and relaxation" - 47.06%; The respondents took the last place - "Extreme kind of relaxation in the lap of nature."

	■often_go_there ■only_once	■went_several_times
Popularity of rest	Akdarya River	2 5 5
places	Tepa kul	2 6 5
	Nurbulok	4 5 5
	Agalyk	5 10 9
Diagram shows the popularity of country	Sazagan	4 10 3
	Kattakurgon Water	7 3 8
side rest places on the territory of the	Mironkul	6 15 11
Samarkand region.	Dobusiya	7 6 11
	Ming Archa	8 11 15
Leadership belongs to Zarafshan Nature	Amankutan	11 13 8
Reserve	Yukori Chinor	11 14 11
	Zarafshon River Area	7 19 9

ISSN 2598 9928 (online), https://ijler.umsida.ac.id, published by Universitas Muhammadiyah Sidoarjo

Copyright © Author(s). This is an open-access article distributed under the terms of the Creative Commons Attribution License (CC

BY). To view a copy of this license, visit https://creativecommons.org/licenses/by/4.0/.

Vol 7 (2020): May DOI: https://doi.org/10.21070/ijler.2020.V7.488 Article type: (Tourism Management)

Figure 9. Diagram No. 8

Note. The popularity of rural recreation areas of the Samarkand region.

The championship belongs to suburban recreational places Yukori Chinor, Ming Arch and the coast of the Zarafshan River (the results of a social survey of the local population using the Survey123 for ArcGIS program)

Conclusion

Thus in conclusion, summarizing the results of the study, we can conclude that the following recommendations can be effective measures for further sustainable development and improvement of ecological tourism in the Samarkand region:

I. Laying high-speed roads and railways to specialized places of country recreation, organization of transport accessibility at affordable prices (environmentally friendly modes of transport - trains, trams, trains).

II. The organization of safe suburban recreational areas that primarily meet all standards of environmental protection measures and the safety of lovers of relaxation in the "wilderness", mainly in places with frequent natural disasters (mudflows, avalanches, rock falls, fires). And the safety of nature itself and its biodiversity from vandalism of people - visitors, their gross invasion of the corners of the wild.

III. Mass training, awareness of the country's population with the so-called "Environmental education" is a set of rules on how to relax in the lap of nature, how to behave in emergency situations and what absolutely forbidden "away" in the wild.

IV. Improving the activities of existing vacation spots, by ensuring a balance of prices and quality of services to holidaymakers, regardless of their citizenship;

V. Ensuring the comfort of vacationers in the lap of nature, provided that the environment is preserved and fauna is protected. Organization: a) bio toilets; b) strictly designated places for swimming and cooking, making fire under strict control; c) the provision of fines and administrative penalties for vandalism and damage to the nature of our region.

VI. A clear distinction between recreational areas and those that should be strictly forbidden to visit due to disturbance, imbalance and unintentional damage to animals and the entire biodiversity of those wild places where so many uninformed "guests" tend to seek.

References

- 1. BN Bundesamt für naturschutzn.d., Natur Sport. Info. https://natursportinfo.bfn.de/.(accessed 24.06.2019)
- 2. Bowker, J.M.; Green, Gary; MuCullom, Dan; Cordell, Ken. 2008. Recreation users fees on federal lands: a test of structural change between 1995 and 2003.
- 3. Candrea and Ispas. (2009) Visitor Management, a tool for sustainable tourism development In Protected Areas. Bulletin of the Transilvania University of Bra şov Vol. 2 (51) Series V: Economic Sciences.
- 4. Callegaro M., Katja Lozar Manfreda, Vasja Vehovar. (2015) Web Survey Methodology. (Research Methods for Social Scientists) 1st Edition. Saga.
- 5. Hennig, S. Naturtourismus naturverträglich gestalten mit dem Konzept der touristischen Servicekette Kanuwanderungen auf der Wiesent. Anliegen Natur. 2017
- Hennig S, Künzl M. (2016) Applying Integrated Nature Conservation Management: Using Visitor Management and Monitoring to Handle Conflicts Between Winter Recreation and Grouse Species in Berchtesgaden National Park. Sustainable Development in Mountain Regions: Southeastern Europe. DOI: 10.1007/978-3-319-20110-8 22
- Hennig, S. (2006). Hennig, S. (2006): Going Ahead: From Visitor Monitoring to Recreational Use Monitoring-The Example of the EU Regional Recreation Area Berchtesgaden National Park/ Exploring the Nature of Management.
- 8. Immoos, U., & Hunziker, M. (2015). The effect of communicative and on-site measures on the behaviour of winter sports participants within protected mountain areas results of a field experiment. eco.mont, 7(1), 17-25. https://doi.org/10.1553/eco.mont-7-1s17
- 9. Kuenzi C., McNeely J. Nature-Based Tourism.2008. DOI 10.1007/978-1-4020-6799-0 8
- 10. Wood, S., Guerry, A., Silver, J. et al. Using social media to quantify nature-based tourism and recreation. Sci Rep 3, 2976 (2013). https://doi.org/10.1038/srep02976
- 11. National Database Legislation of the Republic of Uzbekistan. (2019) ANNEX №1: the Decree of the President of the Republic of Uzbekistan dated January 5, 2019 N UP-5611 (www.lex.uz), Retrieved on January 15, 2020 from
- $12. \ https://nrm.uz/contentf?doc=574255_koncepciya_razvitiya_sfery_turizma_v_respublike_uzbekistan_v_2019-2$

Copyright © Author(s). This is an open-access article distributed under the terms of the Creative Commons Attribution License (CC

Vol 7 (2020): May DOI: https://doi.org/10.21070/ijler.2020.V7.488 Article type: (Tourism Management)

025 godah (prilojenie n 1 k ukazu prezidenta ruz ot 05 01 2019 g n up-5611)

- 13. Nigel D., Sue S. (eds). (2008). Defining protected areas: an international conference in Almeria, Spain. Gland, Switzerland: IUCN. 220 pp
- 14. Sadykova S. N. (2013).Scientific recommendations for the revival of Chor-bag gardens // Young Scientist, No. 3. c. 91-98. URL https://moluch.ru/archive/50/6077/ (accessed: 07/06/2018)
- 15. Sadikova S.N. (2020) Sound insulation of enclosing structures of buildings and monuments. International Scientific Journal ISJ Theoretical & Applied Science Philadelphia, USA. Issue02, volume 82. http://s-o-i.org/1.1/TAS-02-82-7
- 16. https://dx.doi.org/10.15863/TAS.2020.02.82.7
- 17. Zelenka, J. & J. Kaceti (2013). Visitor management in protected areas. Czech Journal of Tourism. 2 (1), 5-18